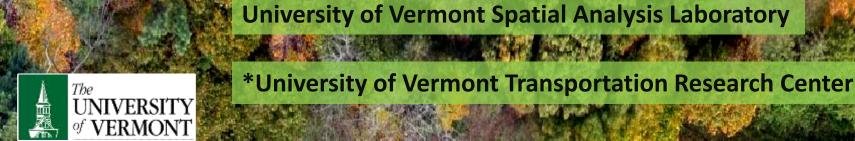




Jarlath O'Neil-Dunne, Sean MacFaden, James Sullivan*, Adam Zylka



Funding

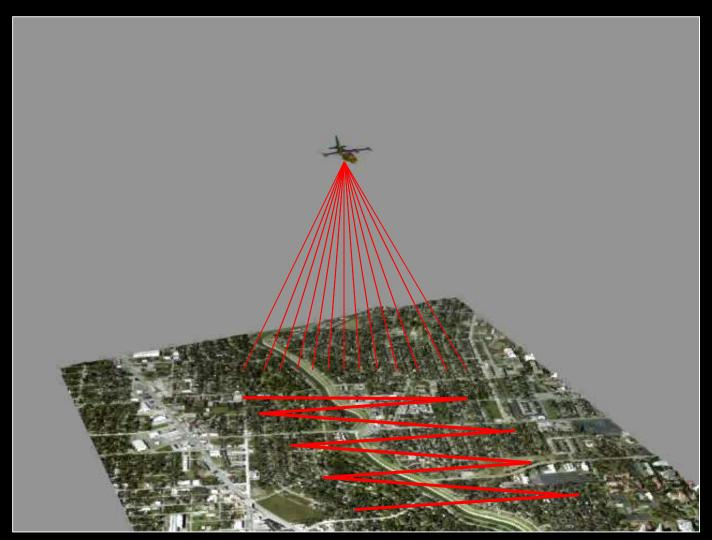
- U.S. Department of Transportation (Cooperative Agreement No. RITARS-12-H-UVM)
- U.S. Forest Service
- National Science Foundation

DISCLAIMER: The views, opinions, findings, and conclusions reflected in this presentation are the responsibility of the authors only and do not represent the official policy or position of the USDOT/RITA, U.S. Forest Service, National Science Foundation, or any State or other entity.

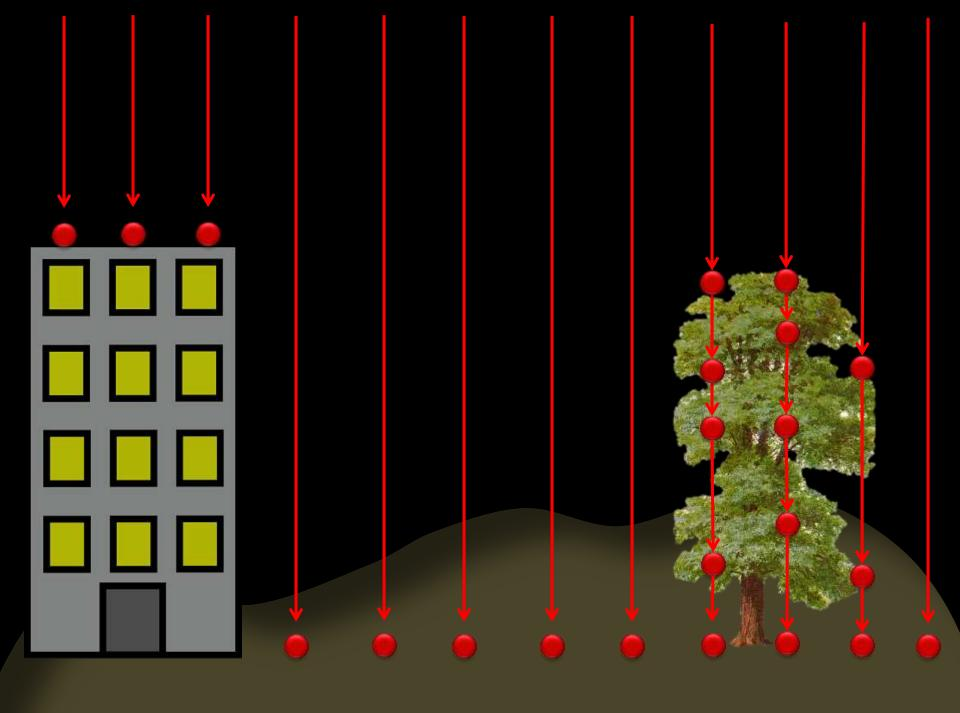


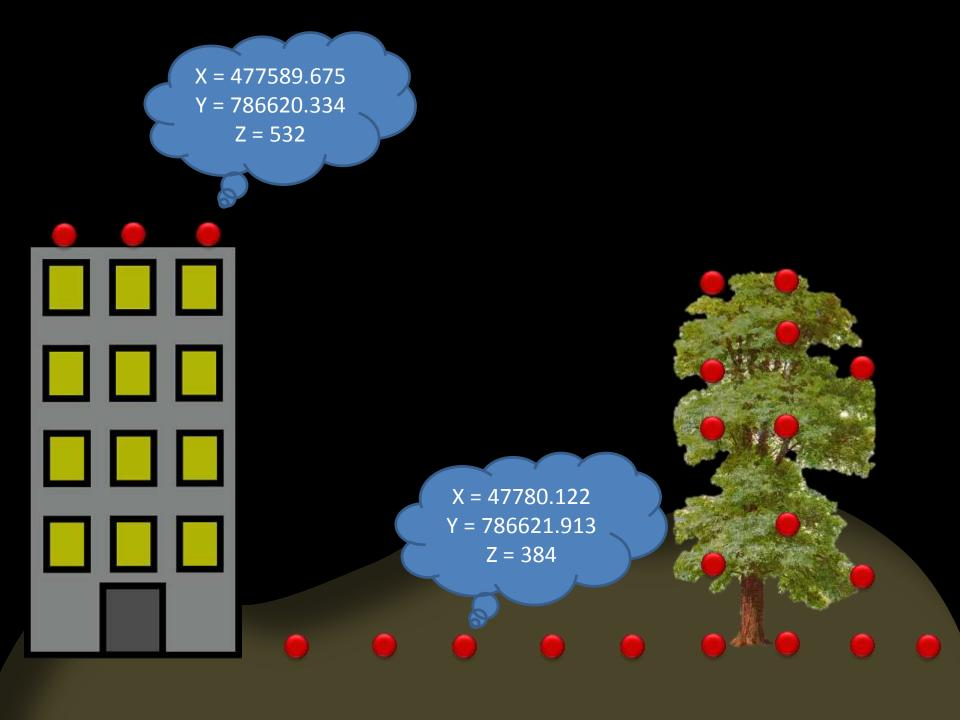



Light Detection And Ranging





Courtesy of Dodson & Associates



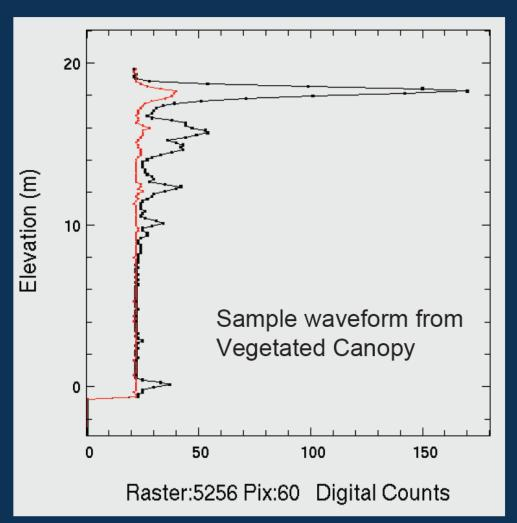


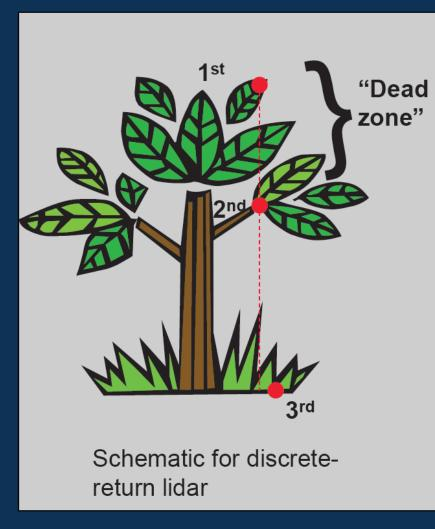






Waveform-digitizing vs. Discrete-return








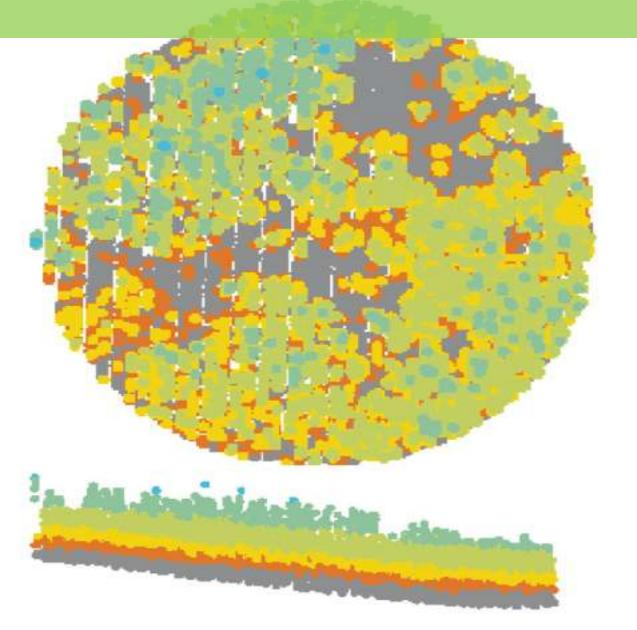


Fig. 10. Classification map based on spectral/LIDAR-based segmentation using both spectral and LIDAR-derived metrics at scale parameter 250.

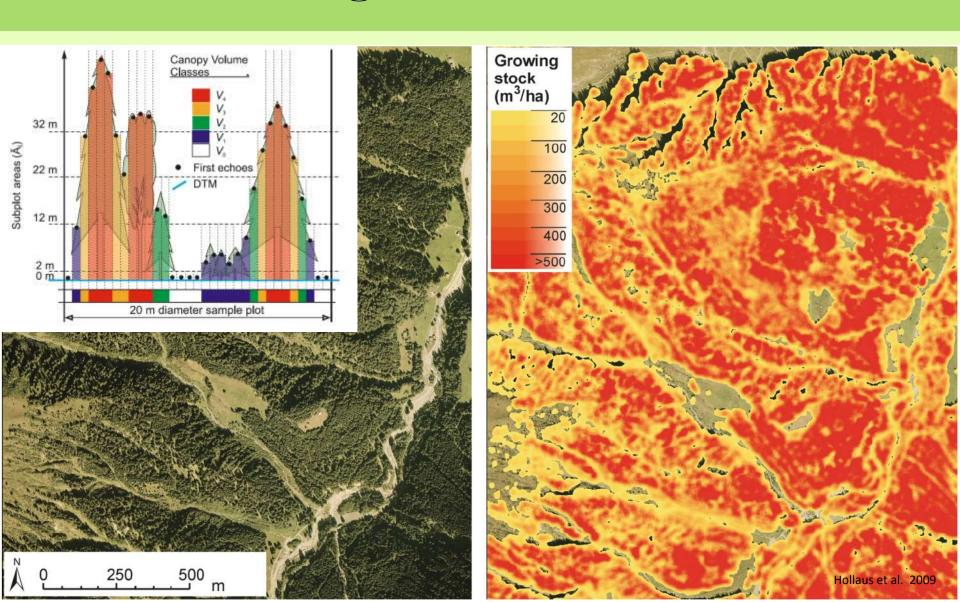
Forest Structure and Biomass



Height (m)


- ♦ 0-2
- 2-4
- 4-6
- 6 10
- 10 15
- 15 20
- 20 25
- 25 30

Growing Stock Estimation








Above Ground Carbon Content

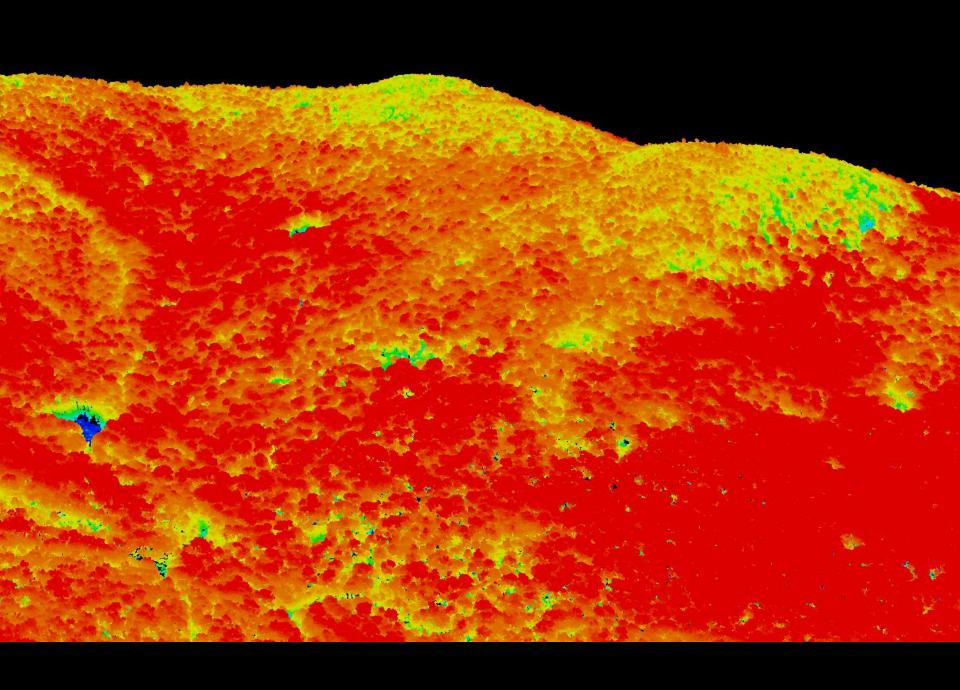




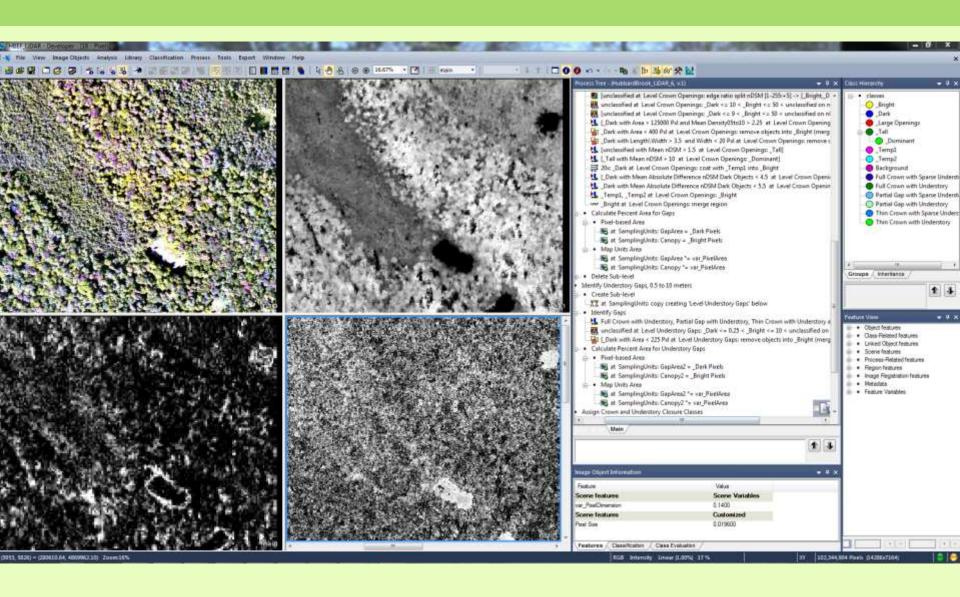









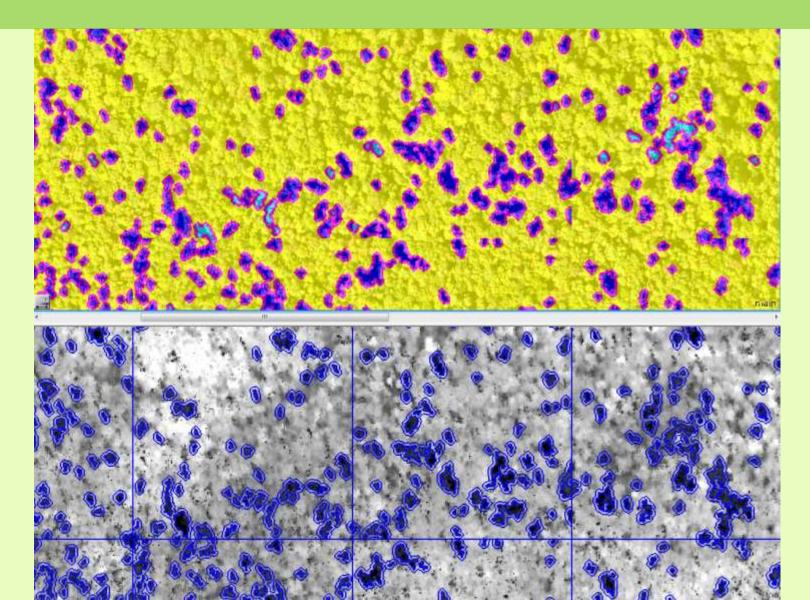
Forest Characterization




Canopy Gaps




Canopy Gaps



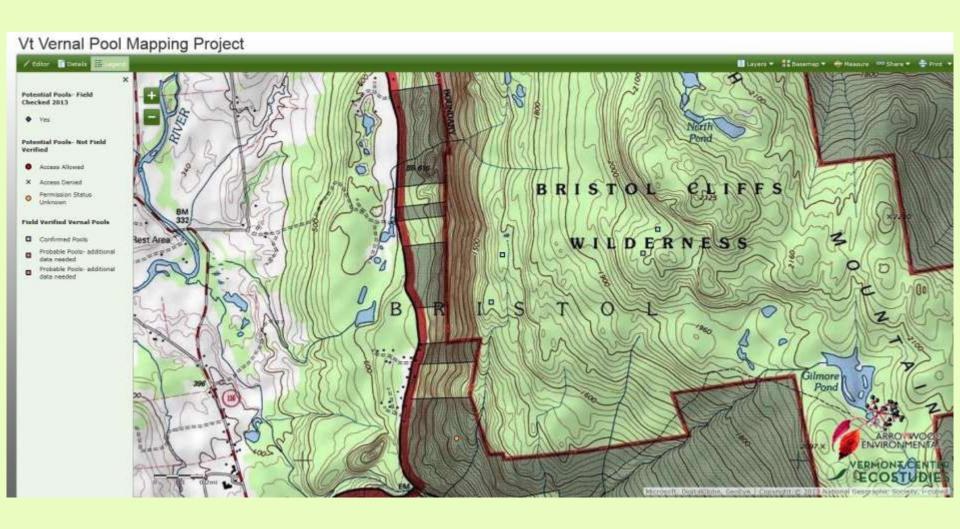
Understory Gaps, 0.5-10m

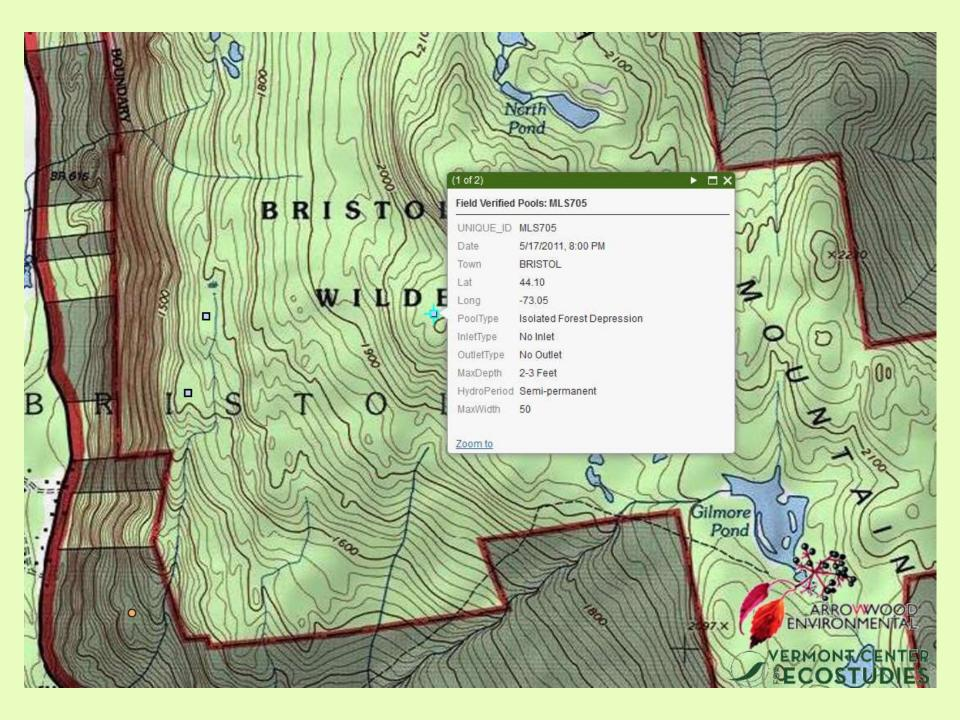



Understory Gaps, 0.5-10m

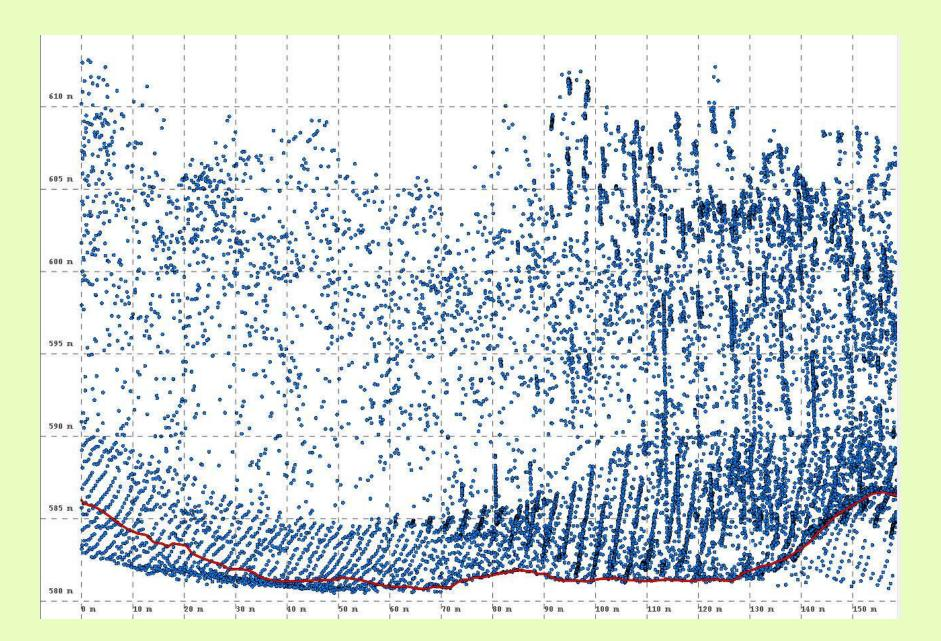


Vernal Pools

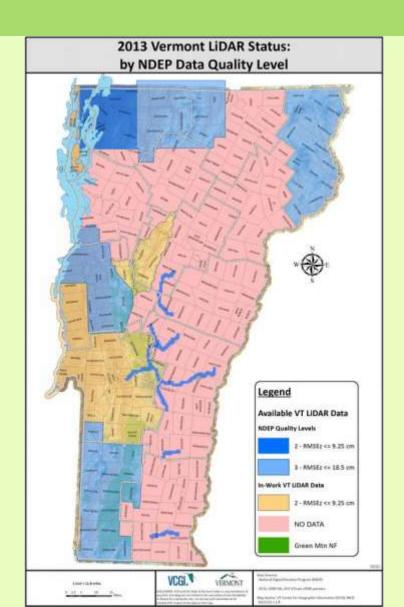


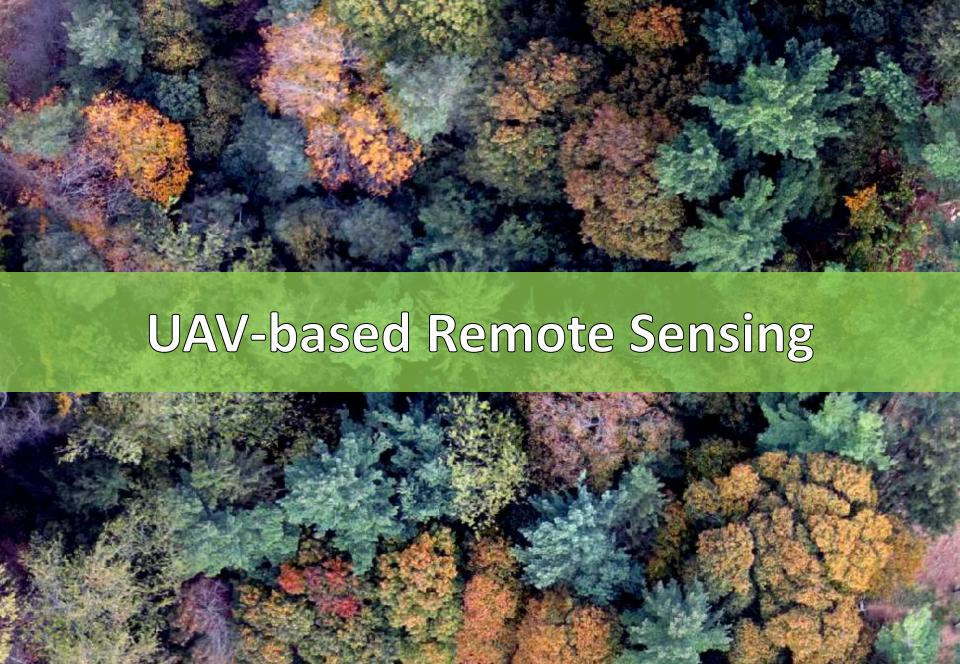






Vermont LiDAR Collections






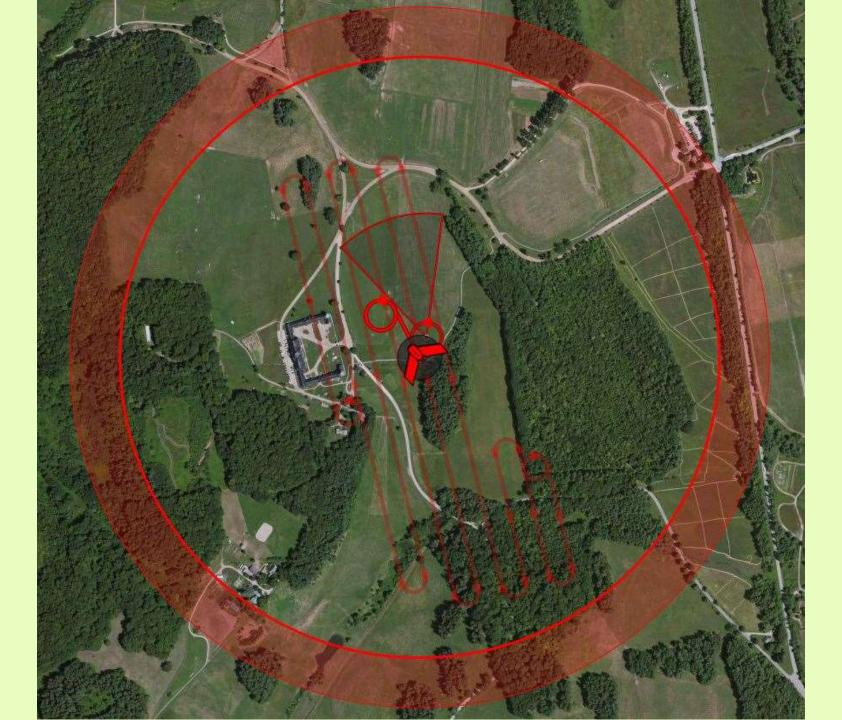
UAV Imagery

✓ Color Orthophotography (and possibly color infrared)

√ 3D Representations


✓ Near Real-time Data Acquisition









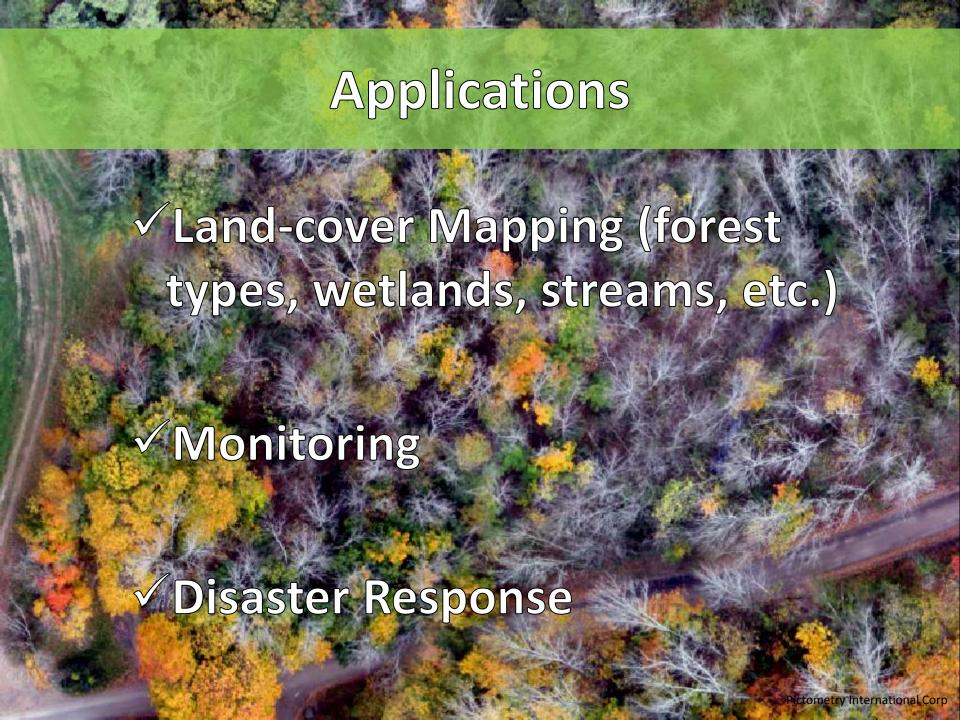














Sean.MacFaden@uvm.edu, 802-656-3007

